British Columbia's

Strategic Wildfire Prevention Program



Wildland Fire Canada 2010 -Kitchener, Ontario

Presented by: Lyle Gawalko

Manager - Fire Management Ministry of Forests and Range Wildfire Management Branch





Agenda



- 1. Strategic Wildfire Prevention Program
 - > Program History
 - > Strategic Threat Analysis
- 2. Wildfire Planning and Risk Management
 - Community Lead Delivery Model
 - Partnerships
- 3. Accomplishments to Date
- 4. Examples
 - > Treatments
 - Successes



Fire Storm 2003





Okanagan Mountain Park Fire, Kelowna

Strategic Wildfire Prevention Program

History

- ➤ Fuel Management Program was initiated after the 2003 fire season
- Recognized that no single agency or government will be able to resolve the fuel management issues facing the province.
- Responder and Public Safety is the top priority





History Continued:

- > Province to Lead Strategic Plan Development, to address fuel management
- ➤ Require a Community Protection Plan for communities with a high probability and consequence of fire in the interface zone.
- Be cost shared with local governments
- > Give priority for funding, fire management planning, fuels mitigation and protection to these areas.
- Mandate long-term community fireproofing programs which will build upon local zoning and building codes.

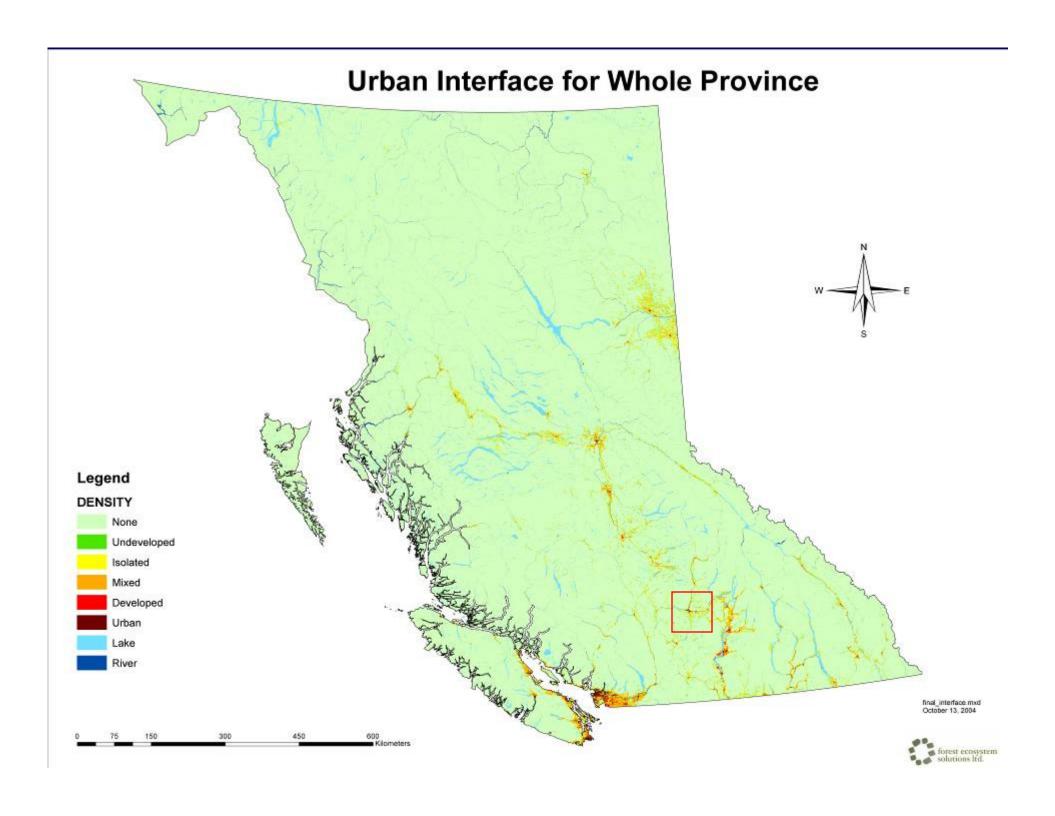
Strategic Wildfire Prevention Program

Threat Analysis

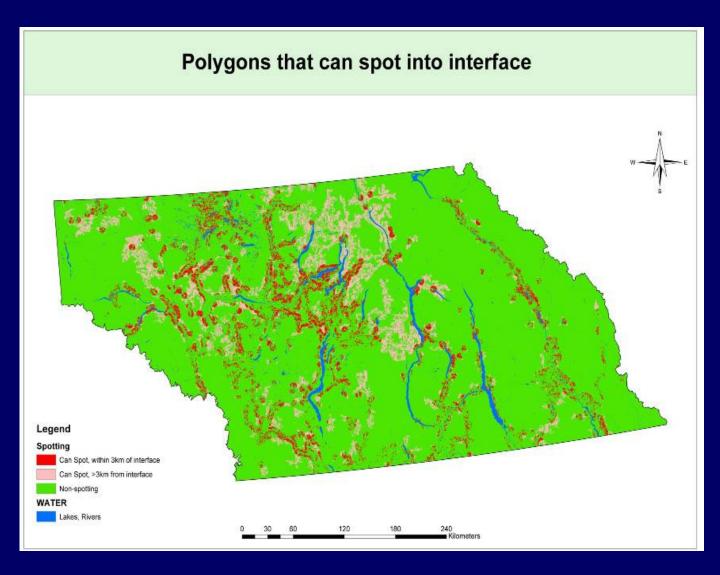
- 2004 Provincial Strategic Threat Analysis shows:
- ➤ 1.7 million ha's of forest land that may pose a threat of fire to communities in B.C -685,000 high risk

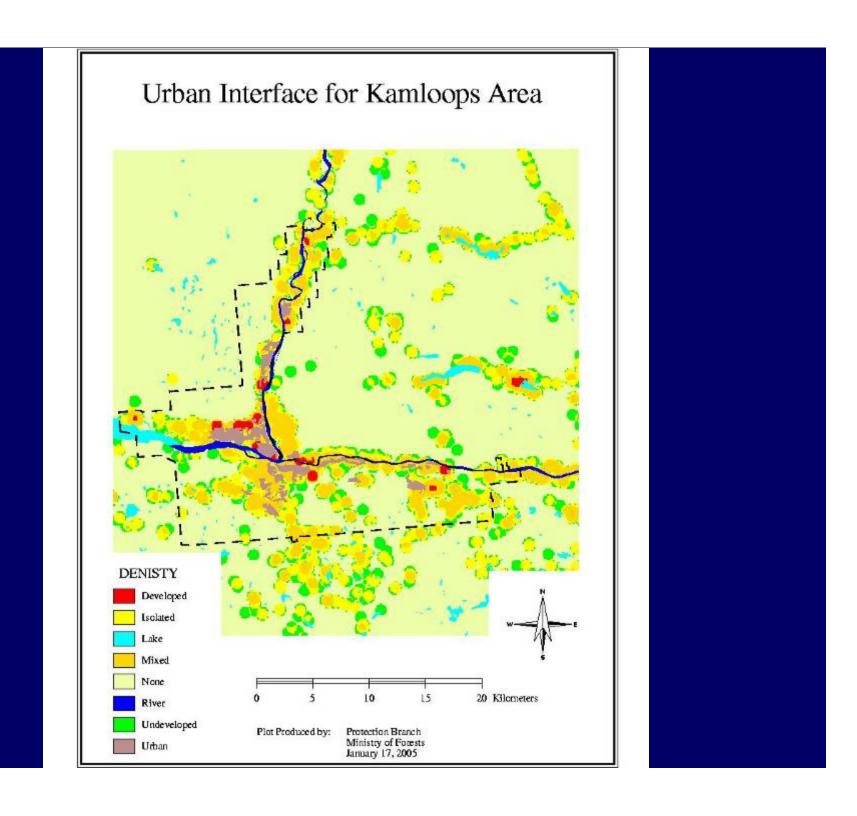
Strategic Threat Analysis

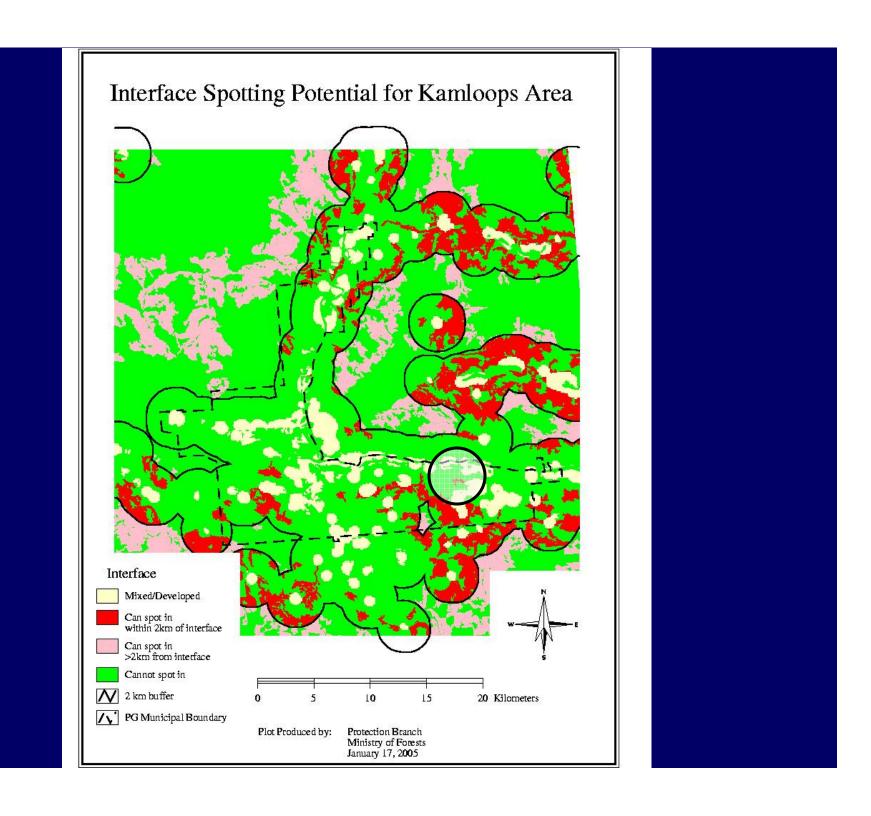
- Strategic threat analysis of the province to assess:
 - Interface areas,
 - > Fire Risk,
 - > Fire Behavior potential,
 - > Combined risk / fire behavior,
 - >Spotting potential into the WUI




Interface Spotting Potential for Southern BC










Mountain Pine Beetle



Mountain Pine Beetle



Provincial Strategic Threat Analysis shows:

1.7 million ha's of forest land that may pose a threat of fire to communities in B.C


Further GIS analysis shows: ~ 460,000 ha of this land is MPB affected



Wildfire Planning and Risk Management

Community Wildfire Protection Plan (CWPP):

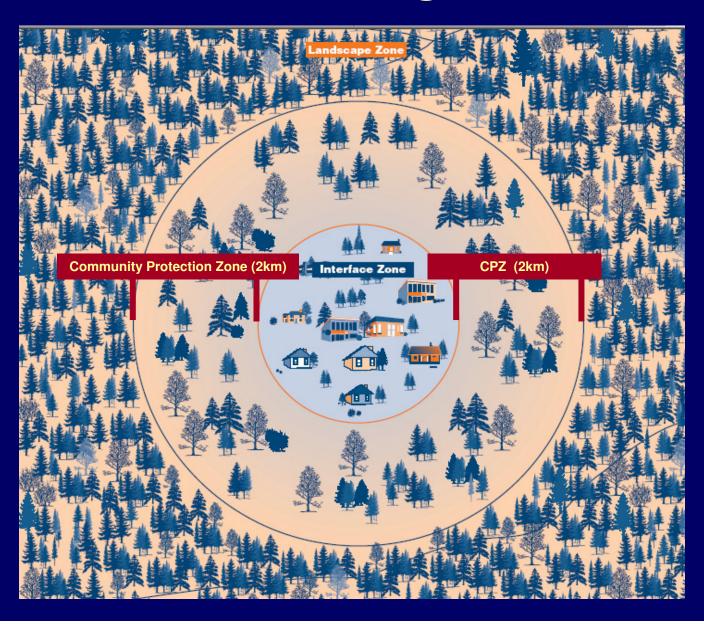
Ultimately the tool that identifies areas that require treatment and their priority



Funded 50% up to \$15,000
Pilot Projects
Funded 50% up to \$25,000
Prescriptions
100% funded
Operational Treatments
75% funded




Planning






Objectives of Fuel Management



A change in fire behaviour under the same weather and topographic conditions

Wildfire Planning and Risk Management

Community initiated delivery model for fuel management activities:



- Partnership between Federal, First Nations, Provincial and Local Governments
- Provincial Fuel Management Working Group facilitates/guides program
- UBCM administers funds
- ➤ First Nations Emergency Services facilitates program for areas adjacent to First Nations communities



Strategic Prevention Program Partnerships























Accomplishments to Date

- > 189 L/G's & 201 First Nations Communities
- > 197 CWPP's either completed or in the process of being completed
- > 18 L/G's have initiated Pilot Projects
- > 83 Operational Treatment Projects
- > 191 WMB crew projects initiated
- > 42,500 ha treated (24,455 MPB/18,055 non MPB)

Examples: Treatment

- Small scale salvage, woodlots, community protection LtC, CFA, major licensees
- Community protection needs to be planned for not an afterthought
 - Fuel management prescription
 - Stocking standards
 - Species selection
 - Silviculture levy



Moore's Meadow Park – Prince George



Rainbow Park - PG



Mt Robson Provincial Park



Evergreen Estates - Kamloops

Treatment Successes

- 2005 West Kelowna estates
- 2009 Alexis Creek
- 2009 Glenrosa
- 2010 Barnhartvale









Treatment Successes

Treatments instrumental in:

- Allowing quicker/safer access for resources (snag removal
- Easier/Quicker access for resources (less debris)
- •Giving F/F time to construct guard
- Quicker guard construction (less line resistance)
- •Giving F/F's time to set up structural protection units
- •Giving emergency services time to carry out evacuations
- •Reduction of surface and ladder fuels enabled successful control & containment
- •Little to no aerial support required (lower fire intensities)

I/C – "The fuel management work that was done was a huge contributing factor to the success of the fire not making it across the guard, and threatening values."







Questions and Comments

